# Mitigation: Options and Examples



HISTORICAL RESEARCH ASSOCIATES, INC.


## Mitigation Options: Examples

- Brochures
- Signage
- Exhibits (Permanent, Temporary, or Traveling)
- Audio Tours
- Virtual Tours
- Educational Programs
- Website and Online Resources
- Oral Histories
- Guided Tours
- Outreach Events





#### **Brochures**





Desert Ridge Investments, El Milagro Campus

## Signage: Exterior Signs and Waysides



Example of an accessible interpretive panel.



Downtown Missoula Partnership Interpretive Kiosk



#### Signage: Interior Signs

# **M** HYDROPOWER

"The infrastructure, highways, and power grids are a lasting legacy that benefitted the people of Sherman County and the entire western U.S."

-Peggy Allen Bird, 2018

**HYDROPOWER** uses moving water to generate energy. As part of a dam system, water flows down through a pipe, or penstock, and spins the blades of turbines to create electricity.

Most electricity in Oregon comes from hydropower dams operated by the U.S. Army Corps of Engineers. The construction of the John Day Dam brought significant changes to Sherman County. In the mid-1960s, the county's population surged as workers arrived with their families to construct the dam and supporting infrastructure. The dam continues to supply electricity to the county and the state.



The John Day Dam was dedicated in 1968. It is one of the largest hydropower projects in the country. Image courtesy of the U.S. Army Corps of Engineers, Portland District.



of the U.S. Army Corns of Engineers, Portland District.





Avangrid Renewables, Golden Hills Wind Project

### **Exhibits: Permanent Exhibits**





New Mexico Historic Sites, Bosque Redondo Memorial / Fort Sumner Historic Site



#### **Exhibits: Permanent Exhibits**









Oregon State Capitol, Welcome Center

### **Exhibits: Temporary Exhibits**



Oregon Historical Society, History of Soccer in Portland





U.S. Army Corps of Engineers, History of the Corps



Oregon State Capitol, Communities of the Fur Trade

## **Exhibits: Traveling Exhibits**



University of Washington, School of Nursing Centennial



Bonneville Power Administration, High Velocity Direct Current Test Center



Associated General Contractors, Oregon-Columbia Chapter Centennial



#### **Audio or Virtual Tours**

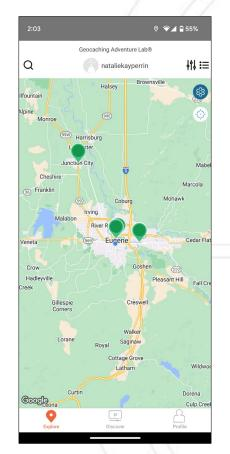


HRA staff enjoying the self-guided *Eugene & Springfield Mural Tours* produced by the Lane Arts Council.



# Educational Programs, Website, and Online Resources







Geocaching by Adventure Lab is an online application the connects people, places, and history.

Images courtesy of the Geocaching Adventure Lab app.



#### **Oral Histories**



NPS.gov (https://www.nps.gov/) / Home

#### Individual Voices, Shared Histories

People's stories are among the most valuable resources that the National Park Service preserves and protects for future generations.



Oral History Resources

(https://www.nps.gov/subjects/oralhistory/resources.htm)

Guidance, best practices, and resources for NPS oral history practitioners



Oral History in Practice >

(https://www.nps.gov/subjects/oralhistory/in-practice.htm)

Oral histories examples and uses from around the service



Spotlight on Oral History >

(https://www.nps.gov/subjects/oralhistory/spotlight. htm)

A showcase of oral history interviews featuring some of the voices and experiences from around the National Park Service



Interviews >

(https://www.nps.gov/subjects/oralhistory/interviews

Listen to recordings and read transcripts



A Sense of Place >

(https://www.nps.gov/oralhistory/podcasts.htm)

A podcast series produced by the National Park Service


Oral histories documents an individual's experience in a specific time or place.

Images courtesy of the National Park Service.



#### **Guided Tours and Outreach Events**





Experts from PacifiCorp and the United States Forest Service lead a guided tour of the North Umpqua Hydroelectric Project and the nearby Medicine Creek petroglyphs. The two agencies discussed the history of the area, its importance to the Tribes, and how the hydroelectric project changed the landscape and community over time.

